

AGENDA SUPPLEMENT (1)

Meeting: Western Area Planning Committee

Place: Council Chamber - County Hall, Bythesea Road, Trowbridge, BA14 8JN

Date: Wednesday 4 September 2024

Time: 3.00 pm

The Agenda for the above meeting was published on <u>Tuesday 27 August 2024</u>. Additional documents are now available and are attached to this Agenda Supplement.

Please direct any enquiries on this Agenda to Ellen Ghey of Democratic Services, County Hall, Bythesea Road, Trowbridge, direct line 01225 718259 or email ellen.ghey@wiltshire.gov.uk

Press enquiries to Communications on direct lines (01225)713114/713115.

This Agenda and all the documents referred to within it are available on the Council's website at www.wiltshire.gov.uk

Part I (Pages 3 - 34)

DATE OF PUBLICATION: Monday 2 September 2024

Presentation Slides





Western Area Planning Committee

4 September 2024

7a) PL/2023/08046 - Land at Pathfinder Way, Bowerhill, Melksham, Wilts

Reserved matters application pursuant to Outline Planning Permission 16/01123/OUT relating to the appearance, landscaping, layout and scale of the Proposed Primary School (including Nursery and SEN provision)

Recommendation – Approve subject to Conditions

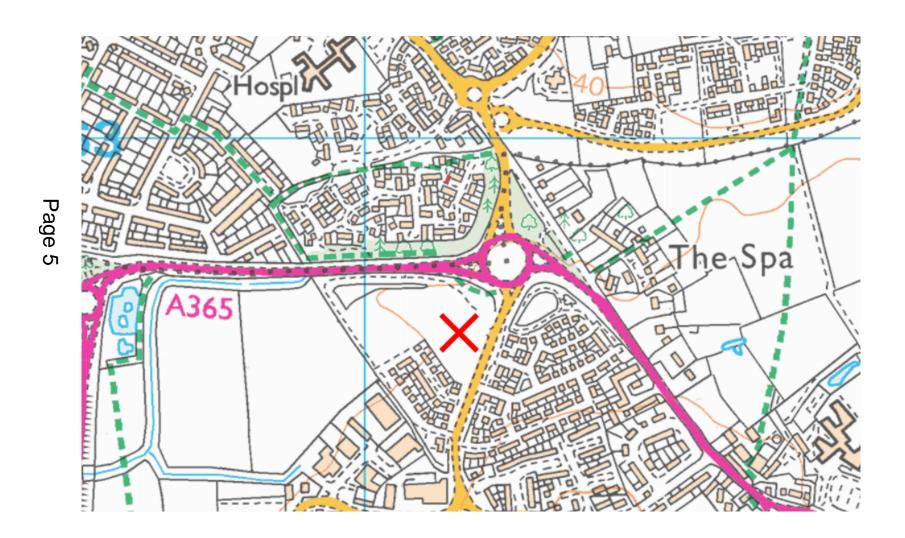




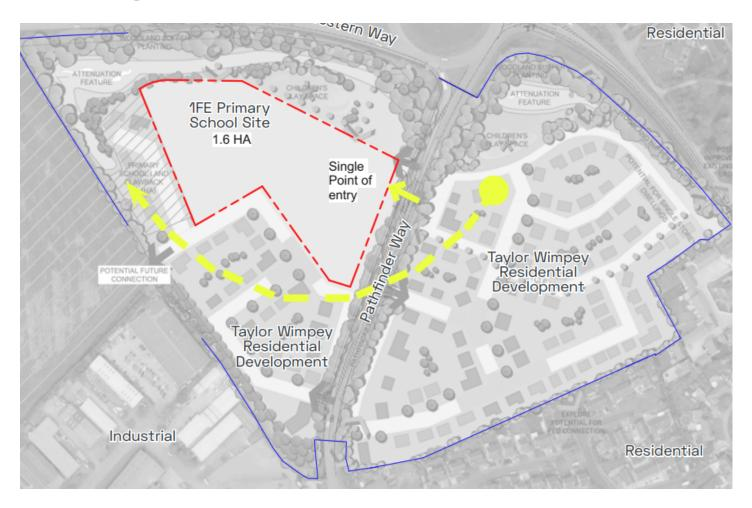
Site Location Plan

Aerial Photography

Site Location



Approved School Site under Original Outline Permission



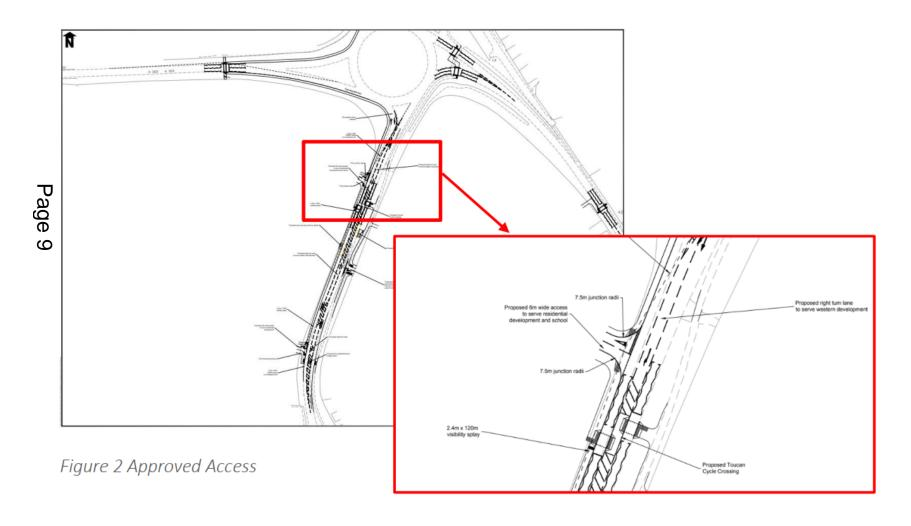
Indicative Masterplan of Outline Permission



Proposed Site Plan



Approved Implemented Access



Photos of site evolution since outline permission secured



2016 Site View from Pathfinder Way - Google Maps



2021 Site View from Pathfinder Way - Google Maps



2018 Site View from Pathfinder Way - Google Maps



2023 Site View from Pathfinder Way - Google Maps

Site photos



Site Photo A



Site Photo B

Site photos







Site Photo D

Site photos



Site Photo E



Site Photo F

Proposed Elevations



Proposed CGI image





Page 16

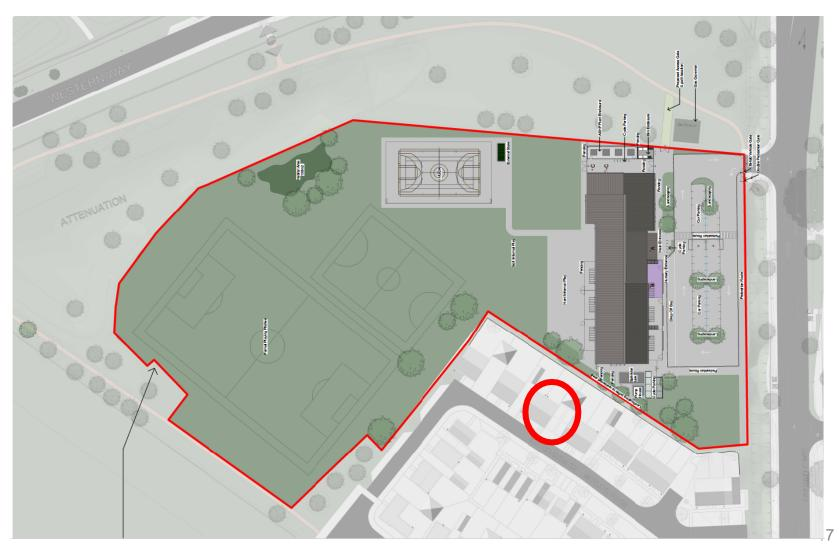
Proposed Site View 3D model



Proposed ground floor plan

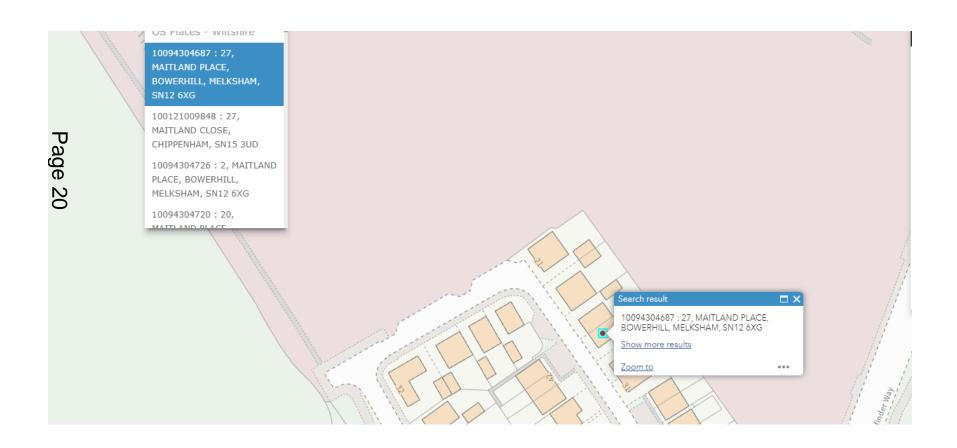


Location of concerned resident

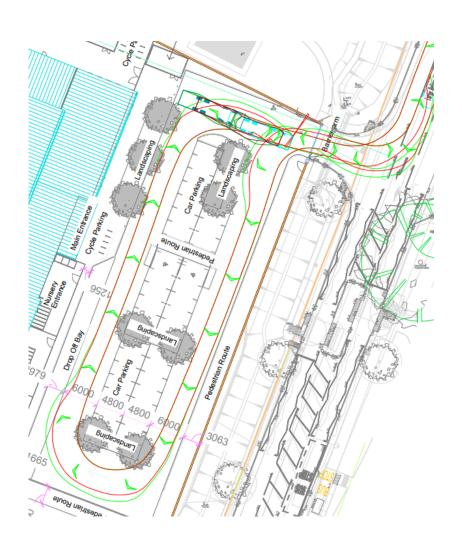


Page 19

Location of concerned resident



Proposed Parking Area

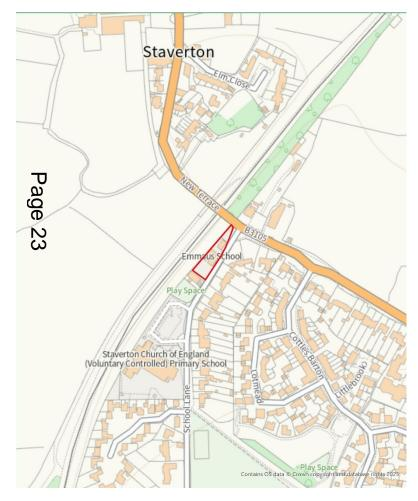




7b) PL/2023/10641 - Emmaus School, School Lane, Staverton, Trowbridge, BA14 6NZ

Demolition of existing modular classroom and rear extension to main school building to accommodate the erection of two storey building on existing playground with erection of single storey rear extension and associated landscaping

Recommendation – Approve subject to Conditions



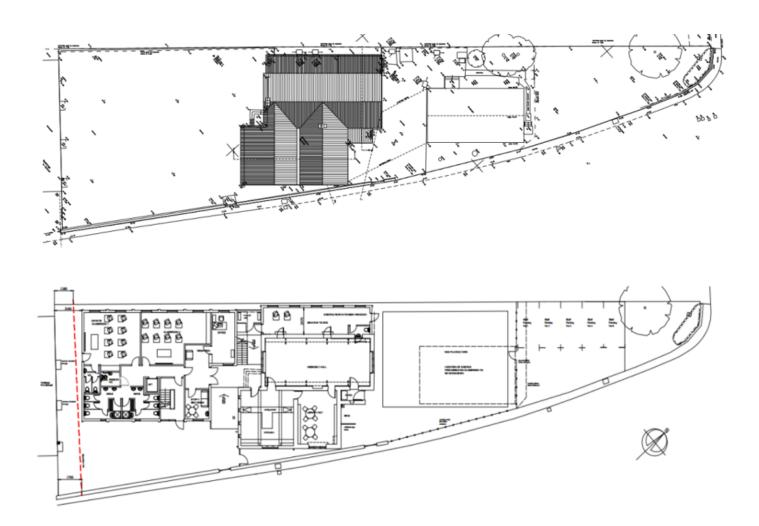




Aerial Photography

Page 24

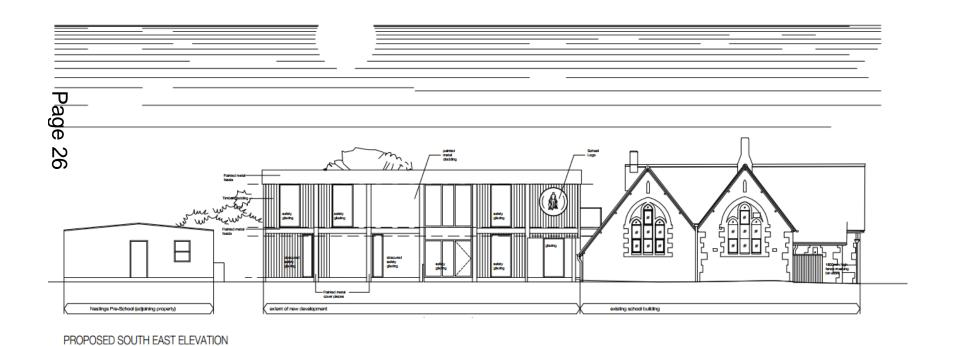
Existing and Proposed Site Plan



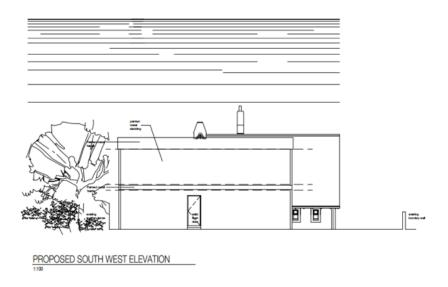
Existing street scene (existing playground – location of the proposed extension)



Proposed street scene

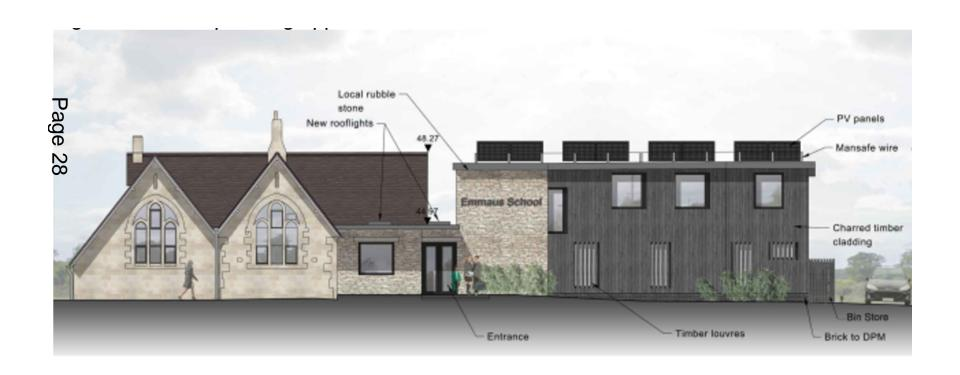


Remaining Elevations





2015 Approval



Existing outbuildings to be removed



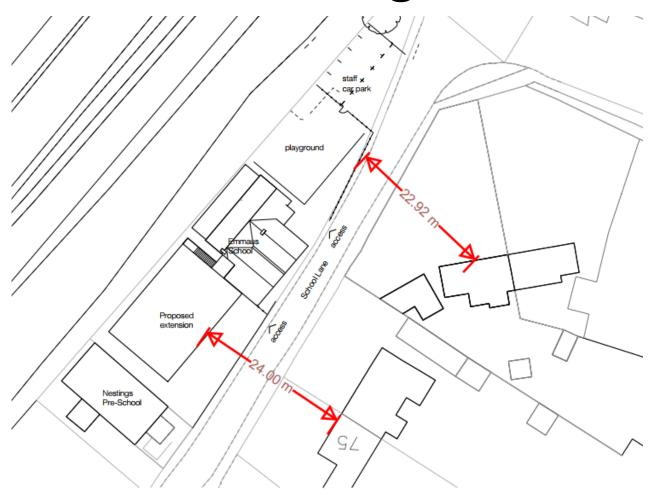
Rear extension to be replaced



View of mobile to be removed (location of new playground)



Relationship to neighbouring dwellings



Location of off-site playing field





Western Area Planning Committee

4 September 2024